PA.19-4

1...

ORNL/RASA-89/19

HEALTH AND SAFETY RESEARCH DIVISION

Environmental Restoration and Waste Management Non-Defense Programs (Activity No. EX 20 20 01 0; ADS3170000)

RESULTS OF THE RADIOLOGICAL SURVEY AT THE FORMER HEPPENSTALL COMPANY SITE, 4620 HATFIELD STREET, PITTSBURGH, PENNSYLVANIA

W. D. Cottrell, J. W. Crutcher, and J. L. Quillen¹

Date of Issue — January 1991

Investigation Team

R. E. Swaja – Measurement Applications and Development Manager W. D. Cottrell – FUSRAP Project Director J. L. Quillen – Field Survey Supervisor

Survey Team Members

R. L. Coleman R. A. Mathis R. E. Swaja A. Wallo III² J. K. Williams

¹Former Martin Marietta Energy Systems, Inc., employee ²U.S. Department of Energy

Work performed by the MEASUREMENT APPLICATIONS AND DEVELOPMENT GROUP

> Prepared by the OAK RIDGE NATIONAL LABORATORY Oak Ridge, Tennessee 37831-6285 managed by MARTIN MARIETTA ENERGY SYSTEMS, INC. for the U.S. DEPARTMENT OF ENERGY under Contract No. DE-AC05-840R21400

CONTENTS

ξį.

;
i
x
i
1
2
2
2
2
3
3
3
4
4
4
4
4
6

LIST OF FIGURES

ι,

1	Diagram showing location of the former Heppenstall Company site, 4620 Hatfield Street, Pittsburgh, Pennsylvania	7
2	Gamma exposure rates (μ R/h) measured on the surface; locations of soil (S and B) samples, dust (M) samples, and smears; and location of direct beta-gamma measurements taken at the former Heppenstall Company site, 4620 Hatfield Street, Pittsburgh, Pennsylvania	8
3	Equipment stored in the warehouse at the former Heppenstall Company site, 4620 Hatfield Street, Pittsburgh, Pennsylvania	9
4	Gamma exposure rates (μ R/h) and locations of direct and transferable alpha and beta-gamma measurements taken on the roof of the warehouse at the former Heppenstall Company site, 4620 Hatfield Street, Pittsburgh, Pennsylvania	10
5	Photograph of a survey team member taking measurements on the roof of the warehouse at the former Heppenstall Company site, 4620 Hatfield Street, Pittsburgh, Pennsylvania	11

v

LIST OF TABLES

- - ---- --

ι.

1	Applicable guidelines for protection against radiation	12
2	Background radiation level and radionuclide concentrations for areas near Pittsburgh, Pennsylvania	13
3	Concentrations of radionuclides in soil and dust samples from the former Heppenstall Company site, Pittsburgh, Pennsylvania	14

vii

ACKNOWLEDGMENTS

ξ,

Research for this project was sponsored by the U.S. Department of Energy's Office of Environmental Restoration under Contract No. DE-AC05-84OR21400 with Martin Marietta Energy Systems, Inc. The authors wish to acknowledge the contributions of T. R. Stewart and D. A. Roberts, of the Measurement Applications and Development Group, and J. M. Fielden, of the Environmental Remediation Group, for participation in the analyses, graphics, and reporting of data for this survey.

ABSTRACT

As part of the Formerly Utilized Sites Remedial Action Program, the U.S. Department of Energy (DOE) is implementing a program to determine the radiological conditions at sites that were used to process radioactive materials under contract with the department's predecessor agencies. During 1955 the former Heppenstall Company site in Pittsburgh, Pennsylvania, was used by an Atomic Energy Commission contractor to process approximately 100,000 lbs of normal uranium metal. Because of insufficient records to document cleanup procedures and to verify the radiological condition of this site, DOE requested a survey.

The radiological survey discussed in this report for the site of the former Heppenstall Company, Pittsburgh, Pennsylvania, was conducted by members of the Measurement Applications and Development Group of Oak Ridge National Laboratory in July of 1989. The survey included a surface gamma scan of the warehouse, collection of indoor soil and dust samples and one outdoor soil sample, and measurement of direct and transferrable alpha and beta-gamma activity. Results of this radiological assessment indicate no detection of radiation levels or radionuclide concentrations above DOE guidelines.

RESULTS OF THE RADIOLOGICAL SURVEY AT THE FORMER HEPPENSTALL COMPANY SITE, 4620 HATFIELD STREET, PITTSBURGH, PENNSYLVANIA*

INTRODUCTION

The U.S. Department of Energy (DOE) is conducting a program to determine radiological conditions at former Manhattan Engineer District and Atomic Energy Commission (AEC) sites used for operations involving radioactive materials. Although much of the government-sponsored research was centered at the national laboratories, commercial facilities were used for storage and processing of uranium and thorium ores and for fabricating and machining metal made from these ores. As a result of these activities, equipment, buildings, and land became contaminated with technically enhanced, naturally occurring radioactive nuclides. These sites were later decontaminated in accordance with contemporary standards. However, subsequent radiological criteria, guidelines, and proposed guidelines have become more stringent for the release of such sites without radiological restrictions, and records documenting decontamination are sometimes not adequate for determining final radiological conditions. Thus, the Formerly Utilized Sites Remedial Action Program (FUSRAP) was initiated to identify these sites and to reevaluate their radiological status.¹ The radiological survey discussed in this report for the former Heppenstall Company site in Pittsburgh, Pennsylvania, is part of the FUSRAP effort and was conducted by members of the Measurement Applications and Development Group of Oak Ridge National Laboratory (ORNL).

The former Heppenstall Company site is located at 4620 Hatfield Street, Pittsburgh, Pennsylvania (Fig. 1). In 1955 Mallinckrodt Chemical Company, an AEC contractor, used the Heppenstall site for approximately six months to heat, press, and water quench uranium metal. According to records, during this period the plant processed approximately 100.000 lbs of normal uranium metal (i.e., uranium that has been processed from natural ores and contains uranium isotopes in ratios approximately equal to their naturally occurring abundances). Although the Heppenstall plant is a large facility, the uranium operation was restricted to a small area of the plant (Fig. 2). Reportedly, protective clothing was worn by all workers handling the material, and thorough cleanup procedures were followed when the operation ceased.²

In 1979 Tippins Inc. purchased the Heppenstall plant to use as an equipment storage warehouse. All equipment used in the uranium processing activities was sold at auction or private sale.³

^{*}The survey was performed by members of the Measurement Applications and Development Group of the Health and Safety Research Division at Oak Ridge National Laboratory under DOE contract DE-AC05-840R21400.

Because of insufficient records to verify the radiological condition of the former Heppenstall Company site, DOE requested a radiological survey. This survey was conducted by members of ORNL's Measurement Applications and Development Group on July 19, 1989.

SURVEY METHODS

The radiological survey of the equipment storage warehouse included (1) a gamma scan at the surface of accessible areas of the building; (2) collection of indoor surface soil samples and one outdoor surface soil sample; (3) collection of dust samples from wall and support beams inside the building; and (4) measurement of direct and removable alpha and beta-gamma surface activity levels inside the building and on the roof.

Using a portable gamma scintillation meter, ranges of measurements were recorded inside accessible areas of the warehouse building. Beta-gamma activity measurements were taken at selected surface locations in the building and on the roof. Smears were taken from selected areas to determine removable alpha and beta-gamma activity levels.

The survey methods followed the plan outlined in Reference 4. A comprehensive description of the survey methods and instrumentation used has been presented in another report.⁵

SURVEY RESULTS

Applicable DOE guidelines for protection against radiation are summarized in Table 1.⁶ Typical background radiation levels for the area near Pittsburgh, Pennsylvania, are presented in Table 2.⁷ These data are provided for comparison with survey results presented in this section. With the exception of measurements of removable radioactivity, which are reported as net disintegrations rates, all direct measurement results presented in this report are gross readings; background radiation levels have not been subtracted. Similarly, background concentrations have not been subtracted from radionuclide concentrations in soil samples.

Indoor Survey Results

Gamma Radiation Levels

Gamma exposure rate measurements taken over accessible portions of the warehouse area generally ranged from 4 to 6 μ R/h. These measurements are shown on Fig. 2. Because the warehouse area is used to store equipment, much of the floor area was inaccessible to survey team members conducting the gamma scan. A view of the warehouse interior is presented in Fig. 3. Higher gamma levels (12 to 16 μ R/h) were measured near Furnaces 2 and 3 (see Fig. 2). Fire bricks used to line these furnaces were identified as the source of the elevated gamma radiation levels. Because naturally occurring radioactive substances are sometimes present in the raw materials used to make bricks and concrete, they typically exhibit higher-than-background gamma exposure rates. These levels ranged from 12 to 16 μ R/h. For unrestricted use of a building or habitable structure, the DOE guideline for gamma radiation is 20 μ R/h above background level (Table 1). All the indoor gamma measurements are below DOE guidelines.

Soil Samples

Inside the warehouse, five systematic soil samples were taken from five locations without flooring. Locations of these samples [labeled (S), 1-5] are shown on Fig. 2. Laboratory analyses for radionuclide concentrations were performed, and results for 226 Ra, 232 Th, and 238 U are shown in Table 3. For these five indoor samples, concentrations of 226 Ra and 232 Th ranged from 0.45 to 1.6 pCi/g and 0.50 to 1.9 pCi/g, respectively. These values are near the background concentrations given in Table 2. and are well below the 5 pCi/g guideline for surface soil given in Table 1. Concentrations of 236 U ranged from 0.64 to 2.1 pCi/g, which, when the percentage error is taken into account, are values near background.

Alpha and Beta-Gamma Measurements

Direct beta-gamma measurements were taken at 13 locations inside the warehouse. Locations of these measurements are given in Fig. 2. Direct beta-gamma measurements ranged from 0.020 to 0.068 mrad/h. These values are well below the guideline value of 0.2 mrad/h (averaged over ≤ 1 m²) given in Table 1 for beta-gamma dose rates.

Two smear samples were obtained from inside the warehouse, one from a support beam and the other from a wall beam (locations M1 and M2 on Fig. 2). Analysis of these two smear samples for removable alpha and beta-gamma surface contamination resulted in levels below the minimum detectable activity for the instrument used.* The DOE guideline for removable surface contamination from uranium residuals is 1000 dpm/100 cm² (Table 1).

Dust Samples

Two dust samples were taken from inside the warehouse and analyzed for radionuclide concentrations. These samples were taken from a wall beam and a support beam, at the same location as the smears. The samples are identified as M1 and M2 on Fig. 2, and results of laboratory analyses are given in Table 3. Concentrations of 226 Ra were 0.57 and 0.78 pCi/g, and concentrations of 232 Th were 0.52 and 0.68 pCi/g. These values are well below DOE guidelines. Concentrations of 238 U were 1.2 and 2.2 pCi/g.

^{*}The instrument-specific minimum detectable activity (MDA) for removable alpha surface contamination is 10 dpm/100 cm². For removable beta-gamma surface contamination, the MDA is 200 dpm/100 cm².

Outdoor Survey Results

Gamma Radiation Levels

One small, outdoor area showed a gamma exposure rate measurement of 16 μ R/h. This measurement was taken at the corner of the warehouse, southeast of the Power House shown in Figs. 1 and 2, at the surface of bricks, near a door. This measurement, which is higher than the warehouse average of 4 to 6 μ R/h and the background gamma exposure rate for the Pittsburgh area, approximately 6 μ R/h (at 1 m), was believed to result from the raw materials used in the bricks. To determine if any residual radioactive material from the former uranium processing activities was present, a soil sample was taken from this location.

Soil Sample

One outdoor biased soil sample was taken near the building, from the location of the 16- μ R/h gamma measurement. The location of this sample (B1) is shown in Fig. 2. Laboratory analysis of this soil sample showed ²²⁶Ra concentrations of 0.65 pCi/g and ²³²Th concentrations of 0.69 pCi/g. Both values are well below the 5-pCi/g DOE guideline value for surface soils. Concentration of ²³⁸U was 0.95 pCi/g, which is near the background uranium concentration for the Pittsburgh area.

Alpha and Beta-Gamma Measurements

Direct beta-gamma measurements were taken at various locations on the roof of the warehouse. Locations and measured values are given in Fig. 4. Direct beta-gamma measurements ranged from 0.02 to 0.04 mrad/h. These values are well below the guideline value of 0.2 mrad/h (averaged over $\leq 1 \text{ m}^2$) given in Table 1 for beta-gamma dose rates.

Six smear samples were obtained from the roof. Locations of these smears are shown in Fig. 4, and a photograph of the roof is given as Fig. 5. Analysis of the six smear samples for removable alpha and beta-gamma contamination resulted in levels below the minimum detectable activity for the instrument used (10 dpm/100 cm² for removable alpha contamination and 200 dpm/100 cm² for removable beta-gamma contamination). The DOE guideline for removable surface contamination from uranium residuals is 1000 dpm/100 cm² (Table 1).

SIGNIFICANCE OF FINDINGS

Results of laboratory analyses for radionuclide concentrations in indoor soil samples taken from the former Heppenstall Company site demonstrated concentrations of ²²⁶Ra, ²³²Th, and ²³⁸U below or near background values for the Pittsburgh area. Measurements of gamma radiation levels inside the warehouse were below DOE guidelines for unrestricted use of a building or habitable structure. Higher-than-background gamma . 1

levels were noted near Furnaces 2 and 3 (Fig. 2). These levels appear to have resulted from naturally occurring radioactive materials used in the production of the fire bricks that line the furnaces. One higher-than-background gamma level was noted outdoors, near an entrance to the warehouse, at the surface of bricks. A biased soil sample was taken from this location, and the laboratory results revealed radionuclide concentrations slightly below background for soils in the Pittsburgh area. All direct and removable alpha and betagamma measurements were well below DOE guidelines.

For the former Heppenstall Company site, measurement of gamma radiation levels, concentrations of radionuclides in soil and dust samples, and direct and removable alpha and beta-gamma measurements are all below DOE guidelines. Therefore, based on the results of this radiological assessment, it is recommended that this site be eliminated from consideration for inclusion in the DOE remedial action program.

REFERENCES

- 1: U.S. Department of Energy, A Background Report for the Formerly Utilized Manhattan Engineer District/Atomic Energy Commission Sites Program, DOE/EV-0097, September 1980.
- 2. Memorandum, Paul H. Daley, President and CEO, Heppenstall Company, Pittsburgh, Penn., to Andrew Wallo III, U.S. DOE, Division of Facility and Site Decommissioning Projects, Office of Nuclear Energy, Washington, D.C., November 10, 1987.
- Memorandum, George Tippins, Chairman and CEO, Tippins Inc., Pittsburgh, Penn., to Harry L. Crouse, Earth Sciences Consulting. Triangle Park, Export, Penn., November 18, 1987.
- W. D. Cottrell, Oak Ridge National Laboratory, correspondence to A. J. Whitman, U.S. Department of Energy, Headquarters, "Radiological Survey of Private Properties in Lodi, New Jersey," August 15, 1984.
- T. E. Myrick, B. A. Berven, W. D. Cottrell, W. A. Goldsmith, and F. F. Haywood, Procedures Manual for the ORNL Radiological Survey Activities (RASA) Program, ORNL/TM-8600, Oak Ridge National Laboratory, Oak Ridge, Tenn., April 1987.
- 6. Guidelines for Residual Radioactive Material at Formerly Utilized Sites Remedial Action Program and Remote Surplus Facilities Management Program Sites, Rev. 2, U.S. Department of Energy, March 1987.
- 7. T. E. Myrick, B. A. Berven, and F. F. Haywood, State Background Radiation Levels: Results of Measurements Taken During 1975-1979, ORNL/TM-7343, Oak Ridge National Laboratory, Oak Ridge, Tenn., November 1981.

ORNL-DWG 91-6028

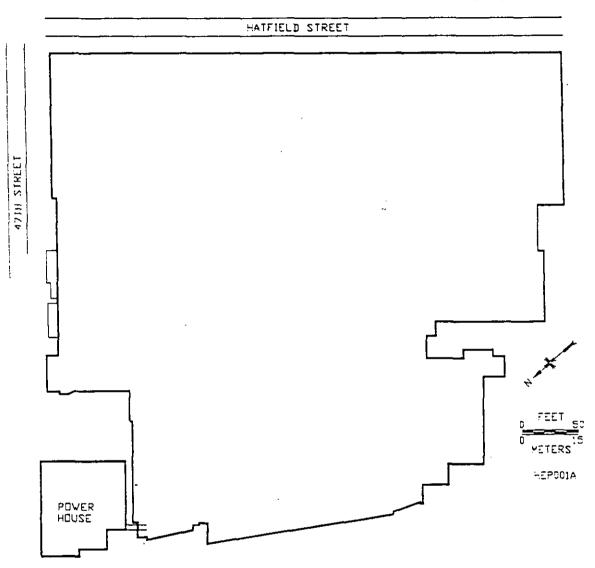


Fig. 1. Diagram showing location of the former Heppenstall Company site, 4620 Hatfield Street, Pittsburgh, Pennsylvania.

١,

•

•

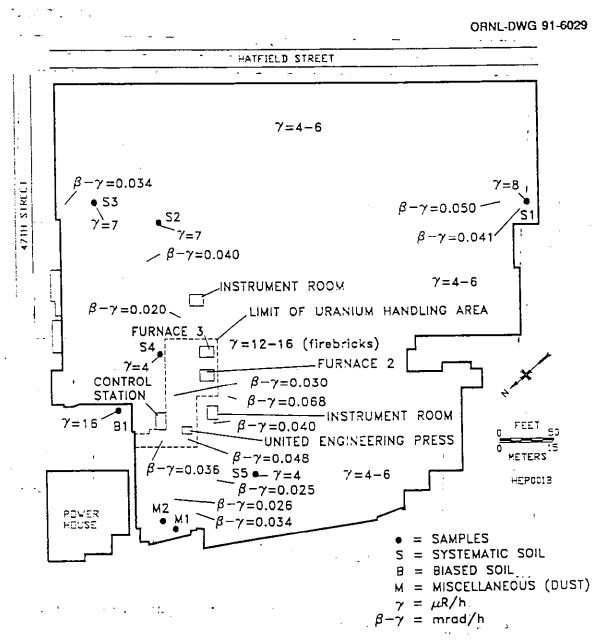


Fig. 2. Gamma exposure rates (μ R/h) measured on the surface; locations of soil (S and B) samples, dust (M) samples, and smears; and location of direct beta-gamma measurements taken at the former Heppenstall Company site, 4620 Hatfield Street, Pittsburgh, Pennsylvania.

8

,**!**

<u>.</u>

ORNL-PHOTO 423-91




Fig. 3. Equipment stored in the warehouse at the former Heppenstall Company site, 4620 Hatfield Street, Pittsburgh, Pennsylvania. Much of the floor area was inaccessible to the ORNL survey team.

ORNL-DWG 91-6030

ţ

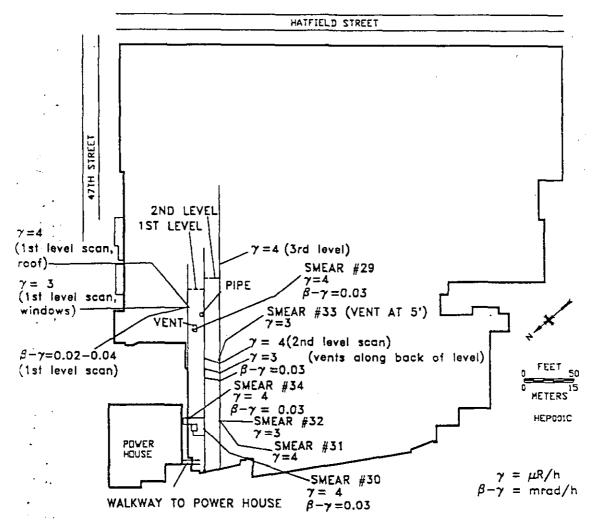

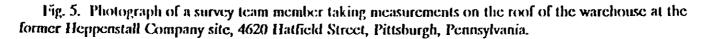


Fig. 4. Gamma exposure rates (μ R/h) and locations of direct and transferable alpha and beta-gamma measurements taken on the roof of the warehouse at the former Heppenstall Company site, 4620 Hatfield Street, Pittsburgh, Pennsylvania.

ORNL-PHOTO 424-91





Mode of exposure	Exposure conditions	Guideline value	
Gamma radiation	Indoor gamma radiation levels (above background)	20 µR/h	
Surface contamina- tion ^a	²³⁸ U and U-natural Fixed on surfaces Removable	5000 dpm/100 cm ² 1000 dpm/100 cm ²	
	²³² Th and Th-natural Fixed on surfaces Removable	1000 dpm/100 cm ² 200 dpm/100 m ²	
м., 	²²⁶ Ra Fixed on surfaces Removable	100 dpm/100 cm ² 20 dpm/100 cm ²	
Beta-gamma dose rates	Surface dose rate averaged over not more than 1 m ²	0.2 mrad/h	
	Maximum dose rate in any 100 cm ² area	1.0 mrad.h	
Radionuclide con- centrations in soil	Maximum permissible con- centration of the following radionuclides in soil above background levels, averaged over a 100 m ² area ²²⁶ Ra ²²⁸ Ra ²³⁰ Th	5 pCi/g averaged over the first 15 cm of soil below the surface: 15 pCi/g when ave- raged over 15-cm-thick soil layers more than 15 cm below the surface	
	²³² Th		
	²³⁸ U	Derived (site specific)	

Table 1. Applicable guidelines for protection against radiation

^aAs used in this table, disintegrations per minute (dpm) means the rate of emission by radioactive material as determined by correcting the counts per minute measured by an appropriate detector for background, efficiency, and geometric factors associated with the instrumentation.

Source: Adapted from Guidelines for Residual Radioactive Material at Formerly Utilized Sites Remedial Action Program and Remote Surplus Facilities Management Program Sites, Rev. 2, U.S. Department of Energy, March 1987. ÷.

Type of radiation measurement or sample	Radiation level or radionuclide concentration	
Gamma exposure rate at 1 m (µR/h)	6	
Concentration of radionuclides in soil (pCi/g)		
²²⁶ Ra	1.4	
²³² Th	1.3	
238U	1.3	

Table 2. Background radiation level and radionuclide concentrations for areas near Pittsburgh, Pennsylvania^a

^aBackground radiation level and radionuclide concentrations are the average of eight sample designations surrounding Pittsburgh, Pennsylvania. Source: T. E. Myrick, B. A. Berven, and F. F. Haywood, State Background Radiation Levels: Results of Measurements Taken During 1975-1979, Oak Ridge National Laboratory, ORNL/TM-7343 (November 1981).

. · •

. .

<u>.</u>		Radion	Radionuclide concentration (pCi/g) ^b		
Sample	Depth 226 _{Ra}	²³² Th	²³⁸ U		
		Systematic soil sa	mples ^c		
S1	0–15	1.5 ± 0.04	1.9 ± 0.06	1.8 ± 1.0	
S2	0-15	1.6 ± 0.03	1.9 ± 0.1	2.1 ± 0.7	
S3	0–15	0.71 ± 0.03	0.69 ± 0.05	<1.7	
S4	0-15	0.58 ± 0.01	0.62 ± 0.03	.0.64 ± 0.4	
S5	0–15	0.45 ± 0.01	0.50 ± 0.02	0.99 ± 0.3	
		Biased soil san	pled		
B1	0–15	0.65 ± 0.02	0.69 ± 0.03	$0.95 \pm 0.6^{\circ}$	
		Dust sample.	5 ^e		
M1	f	0.78 ± 0.04	0.68 ± 0.06	2.2 ± 2	
M2	f	0.57 ± 0.03	0.52 ± 0.05	1.2 ± 0.9	

Table 3. Concentrations of radionuclides in soil and dust samples from the former Heppenstall Company site, Pittsburgh, Pennsylvania

^aLocations are shown on Fig. 2.

^bIndicated counting error is at the 95% confidence level ($\pm 2\sigma$).

^cThe systematic soil samples were taken irrespective of gamma exposure rates. ^dThe biased sample was taken from an area showing elevated gamma exposure rates. ^eThe dust samples were taken from a wall beam (M1) and a support beam (M2). ^fThe dust samples were collected from the beam surfaces.

ORNL/RASA-89/19

INTERNAL DISTRIBUTION

1. B. A. Berven

ι, 🕈

- 2. R. F. Carrier
- 3-7. W. D. Cottrell
 - 8. A. G. Croff
 - 9. J. W. Crutcher
 - 10. L. M. Floyd
 - 11. R. D. Foley
 - 12. M. W. Francis
 - 13. S. V. Kaye
 - 14. P. Y. Lu

- 15. P. T. Owen
- 16. R. E. Rodriguez
- 17-19. R. E. Swaja
 - 20. J. K. Williams
 - 21. Central Research Library
- 22-23. Laboratory Records24. Laboratory Records RC
- 25-30. MAD Records Center
 - 31. ORNL Technical Library, Y-12
 - 32. ORNL Patent Section

EXTERNAL DISTRIBUTION

- 33. J. D. Berger, Oak Ridge Associated Universities, E/SH Division, Environmental Survey and Site Assessment Program, P.O. Box 117, Oak Ridge, TN 37831-0117
- 34. R. W. Doane, TMA/Eberline, Inc., 601 Scarboro Road, Oak Ridge, TN 37830
- 35-38. J. J. Fiore, U.S. Department of Energy, Eastern Division of Facility and Site Decommissioning Projects (EM-42), Washington, DC 20545
- 39-41. G. K. Hovey, Bechtel National, Inc., FUSRAP Department, P.O. Box 350, Oak Ridge, TN 37831-0350
 - 42. L. R. Levis, Office of Technical Services, Roy F. Weston, Inc., 20030 Century Blvd., Suite 301, Germantown, MD 20874
- 43-45. L. K. Price, U.S. Department of Energy, Oak Ridge Operations Office, Former Sites Restoration Division, P.O. Box 2001, Oak Ridge, TN 37831-8723
 - 46. J. L. Quillen, 4411 Leedy Road, Kingsport, TN 37664
 - 47. J. W. Wagoner, U.S. Department of Energy, Office of Environmental Restoration and Waste Management (EM-423), Decontamination and Decommissioning Division, Washington, DC 20545
 - 48. A. Wallo III, U.S. Department of Energy, Division of Environmental Guidance, EH-231, Washington, DC 20585
- 49-51. W. A. Williams, U.S. Department of Energy, Office of Environmental Restoration and Waste Management (EM-423), Decontamination and Decommissioning Division, Washington, DC 20545
 - 52. Office of Assistant Manager, Energy Research and Development, Oak Ridge Operations Office, P.O. Box 2001, Oak Ridge, TN 37831-8600
- 53-62. Office of Scientific and Technical Information, U.S. Department of Energy, P.O. Box 62, Oak Ridge, TN 37831